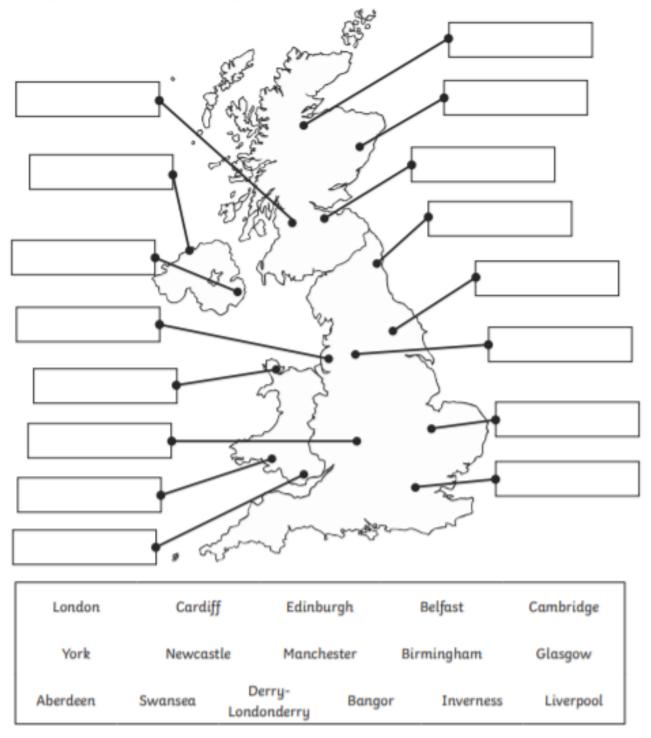
<u>Year 3 and 4 Home Learning</u> <u>Geography Week 2</u> <u>Monday</u>

We have been learning about the Oceans and Continents of The World. We have also looked at where some of the seas are...

Learn where the major cities are... You can use an Atlas or map of the UK if you want... OR look at the labelled map (answers)... Then when you have learnt them, quiz yourself using the blank map... How many did you get right? - Check on the labelled map for the answers.

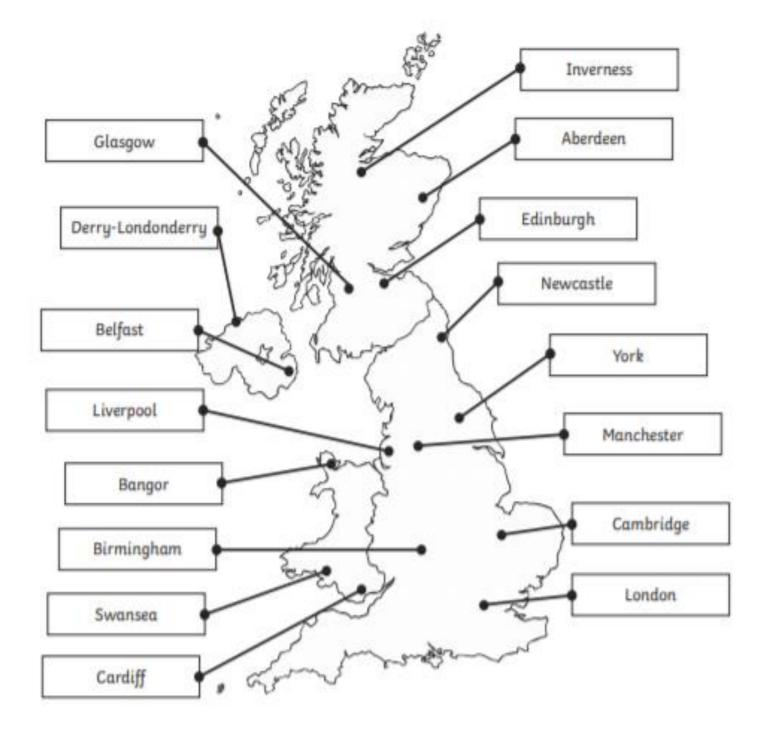
Map of Cities in the United Kingdom

Can you locate these cities on your map? Don't forget to label with capital letters!

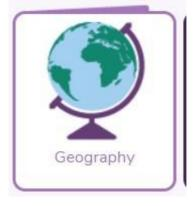


Extension: Which of these cities has the largest population? Which has the smallest population? Use books and the internet to help you find the answer.

Answers



USE YOUR PURPLEMASH LOGIN..



Then



You should already know these... So use these games to help you learn / revise them.



Challenge yourself

